# Bird Conservation International

www.cambridge.org/bci

# **Research Article**

**Cite this article:** Tsetagho G, Bradfer-Lawrence T, Taku AI, Abernethy KA, Abwe EE, Tsi Angwafo E, Atuo F, Fichtler M, Fotso R, Shirley MH, Morgan BJ, Languy M, Maisels F, Oslisly R, Powell L, Smith T, Thomassen HA, Waltert M, Wolfe J, Whytock RC (2023). Modeling the potential distribution of the threatened Grey-necked Picathartes *Picathartes oreas* across its entire range. *Bird Conservation International*, **33**, e65, 1–9 https://doi.org/10.1017/S0959270923000175

Received: 28 December 2022 Revised: 25 April 2023 Accepted: 30 April 2023

#### Keywords:

Habitat suitability; *Picathartes oreas*; Protected area; Species distribution modelling

**Corresponding author:** Guilain Tsetagho; Email: gtseguil@yahoo.fr

# Modeling the potential distribution of the threatened Grey-necked Picathartes *Picathartes oreas* across its entire range

Guilain Tsetagho<sup>1,3</sup>, Tom Bradfer-Lawrence<sup>2,20</sup>, Awa II Taku<sup>1</sup>, Katharine A. Abernethy<sup>2</sup>, Ekwoge E. Abwe<sup>3,4</sup>, E. Tsi Angwafo<sup>5</sup>, Fidelis Atuo<sup>6</sup>, Martin Fichtler<sup>7</sup>, Roger Fotso<sup>8</sup>, Matthew H. Shirley<sup>9,10</sup>, Bethan J. Morgan<sup>2,3,4</sup>, Marc Languy<sup>11</sup>, Fiona Maisels<sup>2,12</sup>, Richard Oslisly<sup>13</sup>, Luke Powell<sup>14</sup>, Thomas Smith<sup>15</sup>, Henri A. Thomassen<sup>16</sup>, Matthias Waltert<sup>17</sup>, Jared Wolfe<sup>18</sup> and Robin C. Whytock<sup>2,19</sup>

<sup>1</sup>Research Unit of Biology and Applied Ecology, Faculty of Sciences, University of Dschang, Dschang, Cameroon; <sup>2</sup>Biological and Environmental Sciences, Faculty of Natural Sciences, University of Stirling, FK9 4LA, UK; <sup>3</sup>Ebo Forest Research Project, Douala, Cameroon; <sup>4</sup>San Diego Zoo Wildlife Alliance, 15600 San Pasqual Valley Road, Escondido, CA 92027; <sup>5</sup>Laboratory of Sylviculture, Wildlife, Protected Areas and Wood Technology, Faculty of Agronomy and Agricultural Sciences (FASA) PO Box 222, University of Dschang, Dschang, Cameroon; <sup>6</sup>Department of Biology, Southeast Missouri State University, Cape Girardeau, Missouri 63701, USA; <sup>7</sup>Dachverband Deutscher Avifaunisten; <sup>8</sup>Wildlife Conservation Society, Yaoundé, Cameroon; <sup>9</sup>Global Forensics and Justice Center, Florida International University, 3000 NE 151st St, North Miami Beach, FL 33181, USA; <sup>10</sup>Project Mecistops, 5450 Eagles Point Circle #150, Sarasota, FL 34231, USA; <sup>11</sup>Rue de la Bruyère, B-7743 Obigies, Belgium; <sup>12</sup>Wildlife Conservation Society, Global Conservation Program, 2300 Southern Boulevard, Bronx, New York, NY 10460, USA; <sup>13</sup>Agence Nationale des Parcs Nationaux, BP 20379 Libreville, Gabon; <sup>14</sup>Institute of Biodiversity, Animal Health and Comparative Medicine, University of Glasgow, Glasgow, G12 8QQ, Scotland; <sup>15</sup>Department of Ecology and Evolutionary Biology, University of California, Los Angeles 621 Charles E. Young Drive South Room LS5120, Box 951606 Los Angeles, CA 90095-1606 USA; <sup>16</sup>Institute for Evolution and Ecology, University of Tübingen, Building E, Floor 4, Auf der Morgenstelle 28, Tübingen 72076, Germany; <sup>17</sup>Workgroup on Endangered Species, J. F. Blumenbach Institute of Zoology and Anthropology, Georg-August-Universität Göttingen, Bürgerstr. 50 37073, Göttingen, Germany; <sup>18</sup>College of Forest Resources and Environmental Science, Michigan Technological University, 1400 Townsend Dr. Houghton, MI 49931; <sup>19</sup>Okala, 3 More London Riverside, London SE1 2AQ, UK and <sup>20</sup>Centre for Conservation Science, Royal Society for the Protection of Birds (RSPB), 2 Lochside Drive, Edinburgh, UK

## Summary

Understanding the distribution and extent of suitable habitats is critical for the conservation of endangered and endemic taxa. Such knowledge is limited for many Central African species, including the rare and globally threatened Grey-necked Picathartes Picathartes oreas, one of only two species in the family Picathartidae endemic to the forests of Central Africa. Despite growing concerns about land-use change resulting in fragmentation and loss of forest cover in the region, neither the extent of suitable habitat nor the potential species' distribution is well known. We combine 339 (new and historical) occurrence records of Grey-necked Picathartes with environmental variables to model the potential global distribution. We used a Maximum Entropy modelling approach that accounted for sampling bias. Our model suggests that Greynecked Picathartes distribution is strongly associated with steeper slopes and high levels of forest cover, while bioclimatic, vegetation health, and habitat condition variables were all excluded from the final model. We predicted 17,327 km<sup>2</sup> of suitable habitat for the species, of which only 2,490 km<sup>2</sup> (14.4%) are within protected areas where conservation designations are strictly enforced. These findings show a smaller global distribution of predicted suitable habitat forthe Grey-necked Picathartes than previously thought. This work provides evidence to inform a revision of the International Union for Conservation of Nature (IUCN) Red List status, and may warrant upgrading the status of the species from "Near Threatened" to "Vulnerable".

## Introduction

© The Author(s), 2023. Published by Cambridge University Press on behalf of BirdLife International.



The African tropical lowland forest is the second largest rainforest block on the planet and home to many species of global conservation concern (Myers *et al.* 2000). Forest cover throughout the region is being lost due to logging, agricultural expansion, and human settlement (IPBES 2018). Accurately quantifying the distribution and habitat preferences of rare, cryptic, and elusive species in tropical forests can be extremely challenging and population declines can go unnoticed (Préau *et al.* 2018). For many species, even basic information (such as population size and

distribution) is lacking, making it difficult to know which geographical areas should be prioritised for monitoring and protection.

The Grey-necked Picathartes Picathartes oreas is one of only two species in the enigmatic and poorly known family Picathartidae (Bian et al. 2006). This species is endemic to forested Central Africa (McKelvey et al. 2008), and its known distribution is restricted to six countries: Cameroon, the Central African Republic, Republic of Congo, Equatorial Guinea, Gabon, and Nigeria (Birdlife International 2022). Grey-necked Picathartes prefers closed-canopy forest, access to fresh water, and large overhanging rock faces (Awa et al. 2009), and occasionally tree trunks or buttresses (Waltert and Mühlenberg 2000), where it builds nests from mud and fine plant material, often in colonies (Bian et al. 2006, Awa et al. 2009). These habitat requirements and unusual nesting behaviour mean that colonies are often relatively remote and inaccessible (Awa et al. 2009), although in central Gabon they have been observed on the undersides of bridges and it has been suggested that use of such structures may be more widespread than previously thought (Christy and Maisels 2007). The Grey-necked Picathartes is thought to be naturally rare across its range and since year 2000, its global population is considered to be declining with certainly fewer than 10,000 mature individuals (BirdLife International 2022). It is currently listed as "Near Threatened" on the International Union for Conservation of Nature (IUCN) Red List (Birdlife International 2022), and in Appendix I of the Convention on International Trade in Endangered Species of Wild Fauna and Flora (CITES 2021). The main threats to Grey-necked Picathartes are habitat loss and degradation, as well as hunting by humans (BirdLife International 2022).

Nest counts are the standard method for estimating Greynecked Picathartes populations (Bian et al. 2006), and a large number of colonies are known from Cameroon, which is considered to be the species' stronghold (BirdLife International 2022). In Nigeria, a study in the forest blocks of Cross River (the western limit of the species' range) found 164 breeding individuals (Atuo et al. 2016). Colony size can vary from >100 nests (Mont Mbam Minkom: Thompson and Fotso 1995), >50 nests (Dja Faunal Reserve: Christy 1994), and >30 nests (Korup National Park and Mount Nlonako: Bian et al. 2006, Dowsett-Lemaire and Dowsett unpublished report). However, most colonies are thought to contain only 10-15 individuals (Fotso 1999 in BirdLife International 2022). The most detailed studies of the species' ecology to date have been in Mont Mbam Minkom forest (Awa 2008, Awa et al. 2009), an unprotected Important Bird Area (IBA) in the central region of Cameroon (Fotso et al. 2001), and in the Cross River region of south-east Nigeria (Atuo et al. 2014, 2016).

The limited geographical scope of studies of Grey-necked Picathartes means that there is a lack of baseline data from which to evaluate trends and population status. A few colonies are relatively well-known, but little is known about the species' wider distribution, with only a few published records from some range states (e.g. Equatorial Guinea, Gabon, and the Republic of Congo). The current Grey-necked Picathartes distribution map was adopted by IUCN/BirdLife International from the Grey-necked Picathartes action plan and is based on *ad hoc* location reports of the species' nests (Bian *et al.* 2006) and does not include two known sites in the Republic of Congo (Mamonekene and Bokandza-Paco 2006: Gear 2013), or more recent records such as those of Cassidy *et al.* (2010) in the Central African Republic. No attempt has been made to date to estimate the species' potential range. However, we know that since 2001, suitable habitat (closed-canopy forest) is declining across its range, especially in Cameroon (Global Forest Watch 2022, Hansen *et al.* 2013).

Species distribution models (SDMs) are used to estimate the actual and potential distribution of poorly known species (Préau et al. 2018). SDMs integrate known occurrences of species with environmental variables (e.g. temperature, precipitation, forest cover) to create spatially continuous projections of potentially suitable habitat (Pearson and Dawson 2003, Peterson et al. 2011). SDMs typically use machine-learning algorithms to characterise the distribution of a species in geographical and environmental space, and have been adopted widely in ecology and conservation (Jennings and Veron 2015, Peterson et al. 2017, DeMatteo et al. 2017, Freeman et al. 2019). These tools can be used by conservation practitioners to estimate the most suitable areas for a species, infer the probability of presence in regions where no systematic surveys are available/possible, and identify previously unknown areas of habitat that should be investigated further for the species' presence (Elith et al. 2011, Freeman et al. 2019, Bradfer-Lawrence et al. 2021).

In this study, we compiled the largest known database of Greynecked Picathartes nest-site locations from its six known range states (Cameroon, Nigeria, Central African Republic, Equatorial Guinea [Bioko], Gabon, Republic of Congo), and used Maximum Entropy (MaxEnt) models to predict the potential distribution of the species across its entire range. The main objectives of this study were to: (1) identify the most important areas that should be prioritised for monitoring and protection; (2) identify potential suitable areas that have not been surveyed; (3) better inform conservation strategies and actions for the species' long-term survival.

#### **Methods**

#### Study area

The study region lies between 8°S–7°N and 8°E–18°E within the western half of the Guineo-Congolian regional centre of endemism (White 1983) (Figure 1). This area includes three of the BirdLife International-designated Endemic Bird Areas: the Cameroon and Gabon lowlands, the Gabon-Cabinda Coast, and the Cameroon Mountains (Stattersfield *et al.* 1998, http://datazone.birdlife.org/eba/results?reg=14&cty=0). The study region covers the entire published range for the Grey-necked Picathartes (BirdLife International 2022), buffered by 200 km (total area = 100,860 km<sup>2</sup>). This is considered large enough to extend well beyond the range of likely suitable habitat for the Grey-necked Picathartes (e.g., beyond the forest–savannah transition zone in Cameroon, and well beyond the range of known colonies).

# Nest-site locations

Nest-site locations for Grey-necked Picathartes were obtained from three sources. First, we searched the Global Biodiversity Information Facility (GBIF) database for all nest records of the species since 2000 (www.gbif.org). Second, we reviewed published and unpublished reports to identify and contact researchers likely to have GPS coordinates of nest sites. Third, we conducted *ad hoc* field surveys with the assistance of local ecoguards and field assistants in Cameroon to identify new nest locations (Campo Ma'an National Park, Nkom National Park, and the proposed Ebo Forest National Park). The combined number of nest-site locations obtained from GBIF, responses from researchers, and field surveys in Cameroon totalled 339 (Table 1).

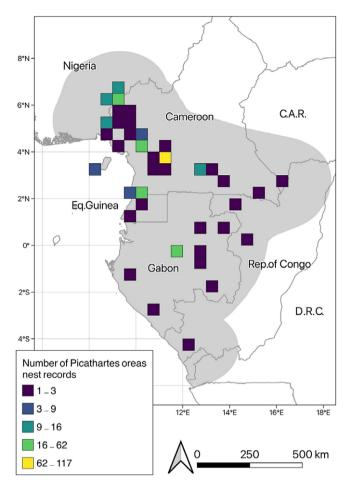


Figure 1. Map showing the study region in grey, with numbers of the Grey-necked Picathartes nest records from between 2000 and 2021 shown in 0.5 degree squares.

 Table 1. Total number of nest-site locations between 2000 and 2021 for each country in the study region.

Country	Number of nest-site locations
Central African Republic	3
Nigeria	82
Gabon	28
Cameroon	216
Equatorial Guinea	7
Republic of Congo	3

# Spatial sampling bias layer

Species occurrence data, such as our nest-site records, are frequently spatially biased, as surveys are often focused on known sites and/or readily accessible locations (Phillips *et al.* 2009). This leads to a bias in environmental values, and hence a mismatch with the background points randomly selected from the wider study region (Barber *et al.* 2022). To control for the effect of spatial bias, we created a proxy for survey effort using a Target Group Sampling approach whereby records for other birds are used to estimate sampling effort under the assumption that the Grey-necked Picathartes would also have been recorded if it were detected (Ponder *et al.* 2001, Phillips *et al.* 2006, Rinnan 2015). We created a species list for all birds with ranges that overlap our study region (BirdLife International 2022). We used this species list to download all records between 2000 and 2021 from GBIF, which gave 200,105 individual records from 814 species within our study region. From these data, we generated a Gaussian kernel density estimate with the kde2d function from the R package MASS, using the default bandwidth (v7.3.54;Venables and Ripley 2002). We used this layer to differentially weight known presences and background points based on sampling effort, where locations in areas of low sampling effort were weighted more heavily than locations in areas where sampling effort was high.

#### Environmental predictors

Environmental predictors came from five sources. The distribution of most species is constrained by climate, so we used 30 arc second Worldclim bioclimatic data (v2.1;Fick and Hijmans 2017). We did not include the Worldclim variables that combine temperature and precipitation (i.e. bio08, bio09, bio18, and bio19), as these have sampling artefacts (Escobar et al. 2014). We also created a forest cover layer from the 30 m resolution Hansen Global Forest Change data (v1.9;Hansen et al. 2013). Using the year 2000 base layer, we then subtracted all pixels where forest has since been lost, to give a "Forest Cover in 2021" layer. To account for the potential influence of anthropogenic pressures on forest habitat, we included the 30 m resolution Forest Landscape Integrity Index (Grantham et al. 2020). This combines both observed and inferred human pressures on extant forest (e.g. from infrastructure, agriculture, etc.), as habitat quality may be severely impaired even if the forest canopy is relatively intact. As a measure of vegetation health, we extracted both the Normalised Difference Vegetation Index (NDVI) and Enhanced Vegetation Index (EVI) from 250 m resolution MODIS (Didan 2015). For both layers we generated mean values for the year 2021. We used both NDVI and EVI because the latter does not saturate as rapidly at higher levels of vegetation chlorophyll, a potential issue in tropical regions (Huete et al. 1997). Finally, we used 3 arc second Shuttle Radar Topography Mission (SRTM)derived elevation data (Farr et al. 2007), from which we also calculated slope using the Terrain Analysis plugin in QGIS (v2.14). Prior to modeling, we resampled all layers to a resolution of 30 arc seconds to match the Worldclim variables. In all resampling, we used mean values, except the slope layer where we used the maximum value. This gave us a total of 21 potential predictor layers: 15 bioclimatic, two forest status, two vegetation indices, elevation, and slope (Table S1). We used variance inflation factors to remove highly correlated variables with the "vifstep" function (default threshold = 10) from the R package usdm (v1.1.18;Naimi et al. 2014). This left us with 11 input variables prior to modeling: "Bio02 - Diurnal temperature", "Bio03 - Isothermality", "Bio11 -Temperature during coldest quarter", "Bio14 - Minimum precipitation", "Bio15 - Precipitation seasonality", "Bio16 - Precipitation in wettest quarter", "Enhanced Vegetation Index", "Forest Cover in 2021", "Forest Landscape Integrity", "Altitude", and "Maximum Slope" (Table S1).

# Species distribution modelling

To avoid inflating parameter estimates, we reduced the 339 nestsite locations to only one observation in each 30 arc second pixel, matching the resolution of the environmental predictors. The 195 occupied pixels were combined with 5,000 randomly selected pixels as background points. Probability of selecting a background point was weighted by the kernel density estimate (see above), but with points at least 20 km from known presences (Geue and Thomassen 2020). We checked the level of spatial autocorrelation in the predictor layers using the R package blockCV (v2.1.1;Valavi et al. 2019), finding a median range of 514.9 km. This distance was used to divide the combined presence and background points into five spatial cross-validation folds with the blockCV function "spatialBlock", with each point appearing in only a single crossvalidation fold. During model refinement, each cross-validation fold is held out in turn as a test set to assess model performance (see below). We attempted to find an even split of Picathartes presence records among the five folds, but due to the clustered nature of the data and relatively high level of spatial autocorrelation in the predictor layers, the best we could achieve was 94, 32, 27, 23, and 19 records per fold.

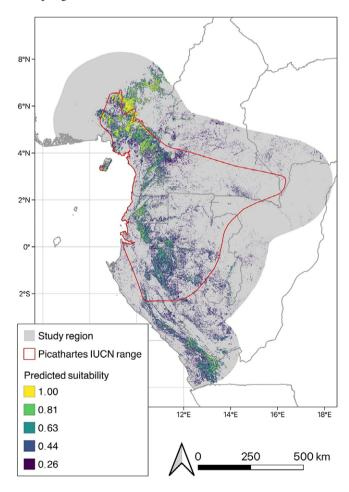
We used maximum entropy to model the potential global distribution of Grey-necked Picathartes using MaxEnt (v3.4.3; Phillips et al. 2018), implemented via the R package SDMtune (v1.1.4;Vignali et al. 2020). A single-method model, such as we used here, is not necessarily inferior to ensemble methods as the models are tuned to obtain the optimal parameter settings (Hao et al. 2020). Best practice is considered to retain a completely unseen testing dataset for final model assessment, however we had too few and unevenly distributed presence records to conduct a robust test in this way. Therefore, we adopted a two-pronged approach: we built a full model using all data in order to maximise predictive power (i.e. without a truly independent testing set), but we also ran sub-models with only four of the folds as defined above, retaining the fifth fold as the unseen testing set. This allowed us to assess the robustness of the dataset; if the sub-models corresponded to each other and to the final full model, it implies consistent associations between Picathartes presence and environmental predictors. Each initial model used the remaining 11 predictor layers. We tuned the models using the SDMtune function "optimiseModel", which finds the combination of hyperparameters and maximises the Area Under the receiver-operator Curve (AUC) value (Swets 1988). For the final model, the highest AUC was obtained with linear and quadratic feature classes, a regularisation multiplier of 0.7 and 500 iterations. With the tuned models we assessed predictor importance using leave-one-out Jackknife tests, using a contribution threshold of 20%. Predictor layers were removed from the model if their exclusion did not reduce the AUC value (Vignali et al. 2020). In the final full model this left only "Maximum Slope" and "Forest Cover in 2021" (Figure 3).

Model fit was assessed using three metrics: the Boyce Index (Hirzel *et al.* 2006), which is considered the most appropriate measure of model performance with presence-only data; the True Skill Statistic (TSS; Allouche *et al.* 2006); and the AUC (Swets 1988). For both the Boyce Index and the TSS, values of close to 1 indicate good model fit and 0 indicates models no better than random, for the AUC, values of >0.9 indicate a good fit and 0.5 indicates the model is no better than random. We generated response curves for the predictors in the final full model to visually examine associations between environmental variables and probability of habitat suitability. Finally, we used Moran's I to check for spatial autocorrelation in the probability of occurrence values, using the R package "Ictools" (v0.2.8; Kalogiru 2020). All analyses were conducted in R (v3.6.0; R Core Team 2019).

To quantify the total area of potentially suitable habitat, we calculated the area in the study region where the predicted suitability exceeded the final full model's Maximum training sensitivity plus specificity value. We then determined the proportion of this area inside protected areas, using data from the World Database of Protected Areas (UNEP-WCMC/IUCN 2022), considering reserves where protection is strictly enforced (i.e. National Parks, Wildlife Reserves, and Wildlife Sanctuaries; full list in Supplementary material).

#### Results

Model performance was high; the final full MaxEnt model had a Boyce Index value of 0.973, an AUC value of 0.871, and a TSS value of 0.568. The sub-models had a mean Boyce Index value of 0.943, mean AUC of 0.842, and mean TSS of 0.632 (Table S2). Jackknife variable importance of the predictor layers in the final full model are shown in Figure 3 and response curves in Figure 4. The two layers retained were: "Maximum Slope", the most important predictor with probability of occupancy peaking at 40 degrees; and "Forest Cover in 2021", with highest occupancy probability at around 70% canopy cover. Despite correcting for sampling bias, spatial autocorrelation was present in the predicted occurrences (Moran's I = 0.59, expected I = -0.0002, resampling z = 63.48, resampling P < 0.001, randomisation z = 63.52, and randomisation



**Figure 2.** Areas predicted as potentially most suitable for Grey-necked Picathartes nests using the Maximum training sensitivity plus specificity value as the minimum threshold.

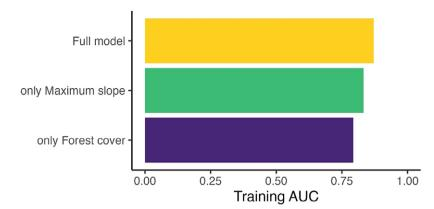


Figure 3. Output of the jackknife test showing training Area Under the receiver-operator Curve (AUC) for the final full model with both predictor variables, and for separate models constructed with only one variable each.

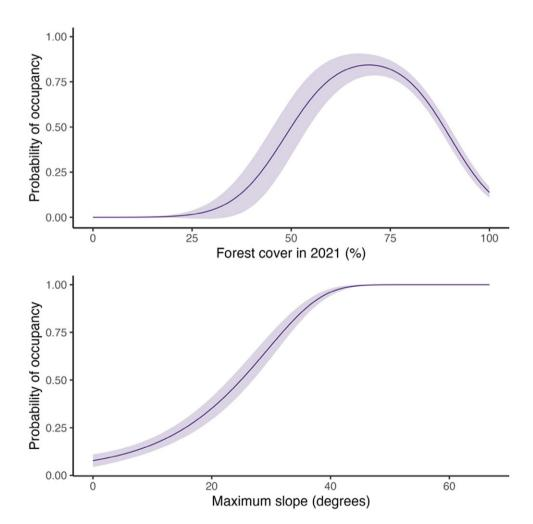


Figure 4. Response curves +/- 1 standard deviation showing change in occupancy probability over the ranges of the environmental predictors included in the final model. These changes in predicted occupancy are to one environmental predictor while the other is allowed to co-vary.

P <0.001). Based on visual comparison of spatial patterns in the predictors and final predictive map, it seems likely that spatial dependence in the slope layer is driving this result rather than sampling bias.

Areas predicted as potentially most suitable for Grey-necked Picathartes are shown in Figure 2 (a full resolution raster is available in Supplementary material). Four key areas are highlighted by the model. (1) Most of the submontane and montane forest of the south-west and north-west regions of Cameroon, and south-eastern Nigeria, especially above 1,000 m (the "Cameroon-Nigerian Afromontane highlands" of White *et al.* 1983). This includes, in Cameroon, the higher altitude parts of the Mount Cameroon,

Takamanda, and Bakossi National Parks and several forest reserves and wildlife reserves (e.g. Banyambo Wildlife Sanctuary). In Nigeria, important protected areas include the south of the Gashaka-Gumti and Cross River National Parks. (2) The highlands north-east of Douala in Cameroon's Littoral Region, including the proposed Ebo forest National Park. (3) Most of the area above 600 m in southern coastal Cameroon, and a transboundary mountain chain that runs from the Monte Alan and Monte Mitra region (Equatorial Guinea) through the Monts de Cristal to the Monts du Chaillu (central and south-east Gabon) and into the Batéké Plateau (Republic of Congo). Important protected areas included east of the Campo Ma'an National Park (Cameroon), Monte Alen and Pico Basile National Parks and La Caldera de San Carlos Scientific Reserve (Equatorial Guinea), and Monts de Cristal, Lope, and Birougou National Parks (Gabon). (4) The Mont Doudou and Mayombe forest ecosystem transboundary area above about 500-600 m, consisting of a mountain ridge running along the coast of Gabon, Congo, Cabinda, and the Democratic Republic of the Congo, running parallel to the Atlantic coast. Important protected areas include Moukalaba-Doudou National Park and the Mayombe highlands (Gabon), Conkouati-Douli National Park and the Dimonika Biosphere Reserve (Republic of Congo), and the eastern end of the Mayumba National Park (Cabinda, Angola). Based on the threshold used, the model did not predict high probability of presence in other areas known to be occupied and used as data points in our model, including the Dja Faunal Reserve in Cameroon, Ivindo National Park in Gabon, and Dzanga-Sangha National Park in the Central African Republic. Based on our survey of the literature and from contacting local experts, these sites have only a single record or (sometimes large) colony each. Likewise, several sites which had no records included in our analysis were predicted to have high probability of presence, including Monts de Cristal and Mayumba National Parks in Gabon, most likely due to the lack of surveys. However, an area just to the north of the Congo-Cameroon border overlapping with the Nki National Park in Cameroon and the proposed Messok-Dja protected area in Congo is highlighted as suitable for Grey-necked Picathartes.

We also present a weighted map derived from the five submodels in Figure S2. Each potentially suitable pixel was weighted by the model's AUC value. General patterns follow those outlined above for the final full model, implying consistent associations between Picathartes presence records and environmental predictors. Our final model suggested there is a total of 17,327 km<sup>2</sup> of potentially suitable habitat for the Grey-necked Picathartes in the study region. However, only 2,490 km<sup>2</sup> (14.4%) of this is within protected areas where conservation designations are strictly enforced.

#### Discussion

Little is known about the ecology and distribution of the Greynecked Picathartes. This study is the first to model its potential global distribution. Results from our final model showed that the species' predicted suitable habitat within its known range (Figure 2) is best explained by maximum slope and forest cover.

# Important predictors influencing Grey-necked Picathartes distribution

The most important predictor in the model was maximum slope. According to our results, potential suitability increases as the slope increases above 40 degrees, meaning Grey-necked Picathartes prefers moderately steep terrain. The high significance is likely due to the specialised nesting requirements of *Picathartes* species, in caves, cliffs, and overhanging rocks in rugged, often steep and less easily cleared areas of forest (Thompson and Fotso 1995, Awa et al. 2009, Monticelli et al. 2011, Burgess et al. 2016). This suggests that nestsite availability is a strong limiting factor to the distribution of the species. Interestingly, some of the largest colonies (e.g. in the Dja Forest Reserve, Cameroon, where we had a record of a single large colony with >50 nests) occur in relatively flat areas, whereas in rugged terrain, colonies generally comprise much fewer nests, often just one or two (GT, RCW, FM, MHS, pers. obs, Harter and Shirley 2007). This suggests that colonial nesting by Grey-necked Picathartes in relatively flat areas may be an adaptation to low nestsite availability. The two nest sites located under concrete bridges in Lope National Park (Gabon) were both single nests, and both were re-located in 2018 at the same sites (Van Giersbergen and Ngonga Ndjibadi 2018), suggesting long nest-site fidelity.

The second important contributor in our model was forest cover, which is not surprising given the nesting habitat requirements of the species (Bian *et al.* 2006, Awa *et al.* 2009). We found that potential suitability increased with forest cover between 50% and 75% and then declines above 75%. This means that medium-high forest cover is most important for Grey-necked Picathartes nest sites, although they may well use closed-canopy forest for their foraging and non-breeding requirements. According to Atuo *et al.* (2016), Grey-necked Picathartes nest-site occurrence is positively correlated with the number of emergent trees, highlighting the importance of canopy forest for the species.

Forest cover is thought to be important for supporting insects, earthworms, millipedes, centipedes, and small vertebrates, constituting the main food sources for the ground-dwelling Grey-necked Picathartes (Awa 2008). In addition, closed-canopy forest likely reduces the otherwise direct impact that a rainstorm may have on mud nests (Atuo *et al.* 2016). The two sites under bridges in Lope, Gabon, were in a savannah–forest mosaic where only narrow gallery forests cross the landscape close to the nests.

The predicted suitability map suggests a smaller area may be suitable for Grey-necked Picathartes than the current published distribution map, largely where there is steep ground. This confirms that the species is more range restricted than previously suggested. Greater consideration should be given to Grey-necked Picathartes protection: the species has a small, fragmented population size which is continuing to decline (BirdLife International 2022), has highly specific nesting habitat requirements (Awa *et al.* 2009), and there are increasing anthropogenic activities in its narrow range. We therefore propose a revision of the IUCN Red List status, as our results may warrant upgrading the species' status from "Near Threatened" to "Vulnerable".

# Priority regions for monitoring and protection

The mountainous (or hilly) regions of west Central Africa above about 500–1,000 m are the most suitable predicted habitat for Greynecked Picathartes. The largest proportion of suitable area by far is in Cameroon and Gabon. Much of the small country of Equatorial Guinea (including the island of Bioko) is suitable for the species, as the continental part of that nation lies at the north-western end of Monts du Chaillu mountain chain, and Bioko is an island at the southern end of the "Cameroon Line" mountain chain. A small area of eastern Nigeria is also suitable. Most reports of Grey-necked Picathartes are from Cameroon (estimated population around 4,000), followed by Nigeria and Gabon (estimated population around 1,000 individuals in each country), and Equatorial Guinea (estimated population around 500 individuals) (Bian *et al.* 2006, Awa *et al.* 2009, Birdlife International 2022). This present study suggests that there may be larger populations of Grey-necked Picathartes in Cameroon and Gabon than anywhere else, if they occupy the modelled suitable habitats, and flags the need for more intensive surveys of potential nesting sites, including the central mountain chain of Gabon, and la Caldera de San Carlos in Equatorial Guinea, and man-made locations such as under bridges.

We identified 17,327 km<sup>2</sup> of suitable habitat for Grey-necked Picathartes, but only 14.4% of this is within protected areas where conservation designations are strictly enforced. Protection is likely critical for Grey-necked Picathartes. In Sierra Leone, Picathartes gymnocephalus colony activity declined in unprotected forest, while colonies inside protected areas remained stable, suggesting that *P*. gymnocephalus colony occupancy and the number of active nests are influenced by human disturbance levels (Burgess et al. 2016). Assuming similar factors influence Grey-necked Picathartes, then unprotected areas known to be occupied should be protected as a matter of urgency. In Cameroon for instance, some predicted areas of suitability where the species has been found fall within existing IBAs, but these are unprotected with no legal status. These include Mount Mbam Minkom forest in the central region of Cameroon, Mount Kupe in the south-west region of Cameroon, the Mount Nlonako forest and Ebo forest, north-east of the Douala Littoral region of Cameroon in Yabassi Keys Biodiversity Area (Fotso et al. 2001). We recently found over 100 nests in the Ebo forest, underscoring its importance for this species. It is critical that other unsurveyed areas are also visited, as confirmed occupancy would aid protection efforts; in Cameroon, Grey-necked Picathartes is listed as a fully protected species by the Ministry of Forests and Wildlife (Awa et al. 2009).

#### **Conservation implications**

Grey-necked Picathartes is listed as "Near Threatened" according to the IUCN/BirdLife criteria largely because of its population size, estimated at 2,500-9,999 individuals (BirdLife International 2022). The regional conservation action plan for the species was drafted in 2006 but has not yet been implemented (Bian et al. 2006). This study shows that the area for suitability of the species is small compared with the existing predicted distribution of the species. Forest loss is a major threat for this and many other species in the region. Conservation action should be then undertaken in the area for the survival of these species found there, using the Grey-necked Picathartes as a flagship/umbrella species to enable conservation of these areas (Awa et al. 2009). To ensure conservation of Greynecked Picathartes, we recommend: (1) an assessment of the population status and distribution of the Grey-necked Picathartes in predicted suitable areas found in this study, with unprotected areas as the main survey targets; (2) the development of a strategic conservation awareness campaign to improve awareness of the threats facing biodiversity in these potential suitable areas, using Grey-necked Picathartes as a flagship species; (3) an assessment of the level of tolerance of the species to human activities; (4) ecological research into the dispersal pattern of the species to understand how resilient populations are to habitat fragmentation.

#### Study limitations

This study did not explore how predictor variables might change over time (such as with climate change) to affect the future distribution of Grey-necked Picathartes (Araujo and Guisan 2006, Andriamasimanana and Alison 2013). Other environmental variables (e.g. soil type or additional measures of human activities) as well as species ecology (e.g. dependency on fine-scale habitat resources, competition, and reproductive rates) should also be considered in the future (Andriamasimanana and Alison 2013). We were unable to include at least one variable (distance from nest site to water) previously found to be important for Grey-necked Picathartes. This variable often drives the distribution of terrestrial species (Bradie and Leung 2017), including, specifically, the congeneric P. gymnocephalus (Burgess et al. 2016, Monticelli et al. 2011), and could account for some of the unexplained variation in our model (Bian et al. 2006, Awa et al. 2008). Unfortunately, distance to water was not available at sufficiently fine resolutions in publicly accessible datasets to use in an analysis of this scale, and we recommend that this information is collected in future when monitoring nests of Grey-necked Picathartes.

# Conclusions

We estimated the global distribution of Grey-necked Picathartes using MaxEnt modeling, finding that slope and forest cover are the most important predictors of its occurrence. The predicted distribution suggests that less habitat is suitable for the species than previously thought. Given the species' restricted range and very specific habitat requirements, we suggest that surveys are carried out across all range states, prioritising potentially suitable unprotected areas identified by our model, in order to better estimate the global population, and that future work investigates the dispersal ability of fragmented populations.

**Acknowledgements.** The study was funded by National Geographic Small Grant (EC-350C-18). We sincerely thank the San Diego Zoo Wildlife Alliance-Ebo Forest Research Project for assistance during fieldwork, Club des Amis des Gorilles (CAG) for their collaboration, as well as our field guides. We also gratefully acknowledge Jacob C. Cooper for providing some species occurrence points, and finally to the reviewers for their valuable comments and suggestions.

**Supplementary material.** The supplementary material for this article can be found at http://doi.org/10.1017/S0959270923000175.

#### References

- Allouche, O., Tsoar, A. and Kadmon, R. (2006) Assessing the accuracy of species distribution models: prevalence, kappa and the true skill statistic (TSS): assessing the accuracy of distribution models. J. Appl. Ecol. 43: 1223–1232.
- Andriamasimanana, R. H. and Alison, C. (2013) Predicting the impacts of climate change on the distribution of threatened forest-restricted birds in Madagascar. *Ecol. Evol.* 3: 763–769.
- Araujo, M. B. and Guisan, A. (2006) Five (or so) challenges for species distribution modelling. J. Biogeogr. 33: 1677–1688.
- Atuo, F. A., Akunke, S. T., Ivande, Z. J. W., Shiiwa, M. and Timothy, J. O. (2016) Current distribution, breeding population and habitat use of the global threatened Grey-necked Picathartes *Picathartes oreas* in south-eastern Nigeria: a call for conservation action. *Ostrich* 87: 101–112.
- Atuo F. A., Ivande, S. T., Wala, Z. and Timothy, J. O. (2014) Effects of hunting camps on breeding Grey-necked Picathartes *Picathartes oreas* in south-east Nigeria. *Oryx* 48: 460–464.

- Awa II, T. (2008) The Bio-ecology of Greynecked Picathartes, Picathartes oreas: Implications for Conservation Management. PhD Thesis, University of Reading, Reading, UK.
- Awa II, T., Dzikouk, G. and Norris, K. (2009) Breeding distribution and population decline of globally threatened Grey-necked Picathartes *Picathartes oreas* in Mbam Minkom Mountain Forest, southern Cameroon. *Bird Conserv. Internatn.* 19: 254–264.
- Barber, R. A., Ball, S. G., Morris, R. K. A. and Gilbert, F. (2022) Target-group backgrounds prove effective at correcting sampling bias in Maxent models. *Divers. Distrib.* 28: 128–141.
- Bian, R. M., Awa II. T., Ndang'ang'a, P. K., Fotso, C. R., Hoffmann, D. and Sande, E. (2006) International species action plan for the Grey-necked Picathartes Picathartes oreas. Nairobi, Kenya: BirdLife International/Sandy, UK: Royal Society for the Protection of Birds.
- BirdLife International. (2022) IUCN Red List for Birds. Accessed online 19 January 2022 from http://www.birdlife.org.
- Bradfer-Lawrence, T., Beresford, A. E., Anderson, G. Q. A., Aung, P. P., Chang, Q., Chowdhury, S. U., Clark, N. A., et al. (2021) Modelling the potential nonbreeding distribution of Spoon-billed Sandpiper *Calidris pygmaea*. *Bird Conserv. Internatn.* **31**: 169–184.
- Bradie, J. and Leung, B. (2017) A quantitative synthesis of the importance of variables used in MaxEnt species distribution models. J. Biogeogr. 44: 1344–1361.
- Burgess, M., Annika, H., Denis, B., Sullay, M., Mohamed, S., Brima, S. T., Juliet, V., et al. (2016) The importance of protected and unprotected areas for colony occupancy and colony size in White-necked Picathartes *Picathartes gymnocephalus* in and around Gola Rainforest National Park, Sierra Leone. *Bird Conserv. Internatn.* 27: 244–255.
- Cassidy, R., Watkins, B. and Cassidy, T. (2010) First record of Grey-necked Picathartes *Picathartes oreas* for Central African Republic. *Bull. Afr. Bird Club* 17: 216–217.
- Christy, P. (1994) Inventaire ornithologique de la Reserve de la Faune du Dja. Rapp. Interméd. Programme ECOFAC Cameroun Group. AGRECO-CTFT 31.
- Christy, P. and Maisels, F. (2007) Grey-necked Picathartes use man-made structures to breed. *Malimbus* **29**: 126–128.
- CITES. (2021) P. 30 in *CITES Appendices I, II and III*. Valid from 14 February 2021. Geneva, Switzerland: Convention on International Trade in Endangered Species of Wild Fauna and Flora.
- DeMatteo, K. E., Miguel, A., Rinas, J. Z., Nicole, S., Rosio, G. S. and Argüelles C. F. (2017) Using niche-modelling and species-specific cost analyses to determine a multispecies corridor in a fragmented landscape. *Plos One* 12: e0183648.
- Didan, K. (2015) MODIS/Terra Vegetation Indices 16-Day L3 Global 250m SIN Grid V061 [Data set]. NASA Earth Observing System Data and Information System (EOSDIS) Land Processes Distributed Active Archive Centers (DAACs). https://doi.org/10.5067/MODIS/MOD13Q1.061.
- Elith, J., Phillips, S. J., Hastie, T., Dudík, M., Chee, Y. E. and Yates, C. J. (2011) A statistical explanation of MaxEnt for ecologists. *Divers. Distrib.* 17: 43–57.
- Escobar, L. E., Lira-Noriega, A., Medina-Vogel, G. and Peterson, A. T. (2014) Potential for spread of white-nose fungus (*Pseudogymnoascus destructans*) in the Americas: use of Maxent and NicheA to assure strict model transference. *Geospat. Health* **9**: 221–229.
- Farr, T. G., Rosen, P. A., Caro, E., Crippen, R., Duren, R., Hensley, S., Kobrick, M., et al. (2007) The shuttle radar topography mission. *Rev. Geophys.* 45: RG2004.
- Fick, S. E. and Hijmans, R. J. (2017) WorldClim 2: new 1-km spatial resolution climate surfaces for global land areas. *Internatn. J. Climatol.* 37: 4302–4315.
- Fotso, C. R., Dowsett-Lemaire, F., Dowsett, R. J., Scholte, P., Languy, M. and Bowden, C. (2001) Cameroon. Pp. 133–160 in L. D. C. Fishpool, and M. I. Evans eds. *Important bird areas in Africa and associated islands: priority sites for conservation*. Cambridge, UK: Birdlife International.
- Freeman, B., Sunnarborg, J. and Peterson, A. T. (2019) Effects of climate change on the distributional potential of three range-restricted West African bird species. *Condor* 121: 1–10.

- Gear, F. (2013) Note: nest of Grey-necked Picathartes *Picathartes oreas* on an overhanging rock near a small waterfall in Lossi Fauna Reserve. *Bull. Afr. Bird Club* **20**: 220.
- Geue, J. C. and Thomassen, H. A. (2020) Unraveling the habitat preferences of two closely related bumble bee species in Eastern Europe. *Ecol. Evol.* 10: 4773–4790.
- Global Forest Watch. (2022) https://www.globalforestwatch.org.
- Grantham, H. S., Duncan, A., Evans, T. D., Jones, K. R., Beyer, H. L., Schuster, R., Walston, J., et al. (2020) Anthropogenic modification of forests means only 40% of remaining forests have high ecosystem integrity. *Nat. Commun.* 11: 5978.
- Hansen, M. C., Potapov, P. V, Moore, R., Hancher, M., Turubanova, S. A., Tyukavina, A., Thau, D., et al. (2013) High-resolution global maps of 21stcentury forest cover change. *Science* 342: 850–853.
- Hao, T., Elith, J., Lahoz-Monfort, J. J. and Guillera-Arroita, G. (2020) Testing whether ensemble modelling is advantageous for maximising predictive performance of species distribution models. *Ecography* 43: 549–558.
- Harter, B. B. and Shirley M. H. (2007) Notes on breeding and conservation of the Grey-necked Picathartes *Picathartes oreas* in mainland Equatorial Guinea. *Ostrich* 78: 97–100.
- Hirzel, A. H., Le Lay, G., Helfer, V., Randin, C. and Guisan, A. (2006) Evaluating the ability of habitat suitability models to predict species presences. *Ecol. Modell*. 199: 142–152.
- Huete, A. R., HuiQing Liu and van Leeuwen, W. J. D. (1997) The use of vegetation indices in forested regions: issues of linearity and saturation. IGARSS'97. 1997 IEEE International Geoscience and Remote Sensing Symposium Proceedings. Remote Sensing – A Scientific Vision for Sustainable Development 4: 1966–1968. https://doi.org/10.1109/IGARSS.1997.609169.
- IPBES. (2018) The IPBES regional assessment report on biodiversity and ecosystem services for Africa. E. Archer, L. Dziba, K. J. Mulongoy, M. A. Maoela, and M. Walters eds. Bonn, Germany: Secretariat of the Intergovernmental Science-Policy Platform on Biodiversity and Ecosystem Services.
- Jennings, A. P. and Veron, G. (2015) Predicted distributions, niche comparisons and conservation status of the spotted linsang and banded linsang. *Mamm. Res.* 60: 107–116.
- Kalogirou, S. (2020) lctools: Local Correlation, Spatial Inequalities Geographically Weighted Regression and Other Tools R package (0.2.8). https:// CRAN.R-project.org/package=lctools.
- Mamonekene, V. and Bokandza-Paco, F. L. (2006) Première observation du Picatharte du Cameroun *Picathartes oreas* au Congo-Brazzaville. *Bull. Afr. Bird Club* 13: 84–85.
- McKelvey, K. S., Aubry, K. B. and Schwartz, M. K. (2008) Using anecdotal occurrence data for rare or elusive species: the illusion of reality and a call for evidentiary standards. *Bioscience* 58: 549–555.
- Monticelli D., Siaka A., Buchanan G. M., Wotton S., Morris T., Wardill J. C. and Lindsell J. A. (2011) Long term stability of White-necked Picathartes population in south-east Sierra Leone. *Bird Conserv. Internatn.* 22: 170–183.
- Myers, N., Mittermeier, R., Mittermeier, C. G., Mittermeier, G. A. B., Fonseca and Kent, J. (2000) Biodiversity hotspots for conservation priorities. *Nature* 403: 853–858.
- Naimi, B., Hamm, N. A., Groen, T. A., Skidmore, A. K. and Toxopeus, A. G. (2014) Where is positional uncertainty a problem for species distribution modelling. *Ecography* 37: 191–203.
- Pearson, R. G. and Dawson, T. P. (2003) Predicting the impacts of climate change on the distribution of species: are bioclimate envelope models useful? *Glob. Ecol. Biogeogr.* 12: 361–371.
- Peterson, A. T., Campbell, L. P., Moo-Llanes, D. A., Travi, B., González, C., Ferro, M. C., Ferreira, G. E. M., et al. (2017) Influences of climate change on the potential distribution of *Lutzomyia longipalpissensu lato* (Psychodidae: Phlebotominae). *Internatn. J. Parasitol.* **10**: 667–674.
- Peterson, A. T., Soberón, J., Pearson, R. G., Anderson, R. P., Nakamura, M., Martínez-Meyer, E. and Araújo, M. B. (2011) *Ecological niches and geographic distributions*. Princeton, NJ, USA: Princeton University Press.
- Phillips, S. B., Aneja, V. P., Kang, D. and Arya, S. P. (2006) Modelling and analysis of the atmospheric nitrogen deposition in North Carolina. *Internatn. J. Glob. Environ. Issues* 6: 231–252.

- Phillips, S. J., Dudík, M., Elith, J., Graham, C. H., Lehmann, A., Leathwick, J. and Ferrier, S. (2009) Sample selection bias and presence-only distribution models: implications for background and pseudo-absence data. *Ecol. Appl.* **19**: 181–197.
- Phillips, S. J., Dudík, M. and Schapire, R. E. (2018) Maxent Software for Modeling Species Niches and Distributions (Version 3.4.1). Available from http://doi.org/biodiversityinformatics.amnh.org/open\_source/maxent/.
- Ponder, W. F., Carter, G. A., Flemons, P. and Chapman, R. R. (2001) Evaluation of museum collection data for use in biodiversity assessment. *Conserv. Biol.* 15: 648–657.
- Préau, C., Audrey, T., Romain, B. and Francis, I. (2018) Modeling potential distributions of three European amphibian species comparing ENFA and MaxEnt. *Herpetol. Conserv. Biol.* 13: 91–104.
- R Core Team (2019) R: A Language and Environment for Statistical Computing. Vienna, Austria: R Foundation for Statistical Computing.
- Rinnan, S. (2015) How to Construct a Bias File with R for Use in MaxEnt Modelling. Accessed online 15 November 2022 from https://scottrinnan. wordpress.com/2015/08/31/how-to-construct-a-bias-file-with-r-for-use-inmaxent-modeling/.
- Stattersfield, A., Crosby, M., Long, A. J. and Wege, D. C. (1998) Endemic bird areas of the world. Priorities for biodiversity conservation. Cambridge, UK: BirdLife International.
- Swets, J. A. (1988) Measuring the accuracy of diagnostic systems. *Science* **240**: 1285–1293.

- Thompson, H. S. and Fotso, C. R. (1995) Rockfowl: the genus Picathartes. Bull. Afr. Bird Club 2: 25–28.
- UNEP-WCMC/IUCN. (2022) Protected Planet: The World Database on Protected Areas (WDPA). www.protectedplanet.net.
- Valavi, R., Elith, J., Lahoz-Monfort, J. J. and Guillera-Arroita, G. (2019) BLOCK CV: an R package for generating spatially or environmentally separated folds for *k*-fold cross-validation of species distribution models. *Methods Ecol. Evol.* **10**: 225–232.
- Van Giersbergen, P. L. M. and Ngonga Ndjibadi, G. (2018) Further evidence of Grey-necked Picathartes *Picathartes oreas* using man-made structures for nesting. *Bull. Afr. Bird Club* 25: 205–207.
- Venables, W. N. and Ripley, B. D. (2002) *Modern applied statistics with S.* Fourth edition. New York, USA: Springer.
- Vignali, S., Barras, A. G., Arlettaz, R. and Braunish, V. (2020) SDMtune: an R package to tune and evaluate species distribution models. *Ecol. Evol.* 10: 11488–11506.
- Waltert, M. and Mühlenberg, M. (2000) A nest of Grey-necked Picathartes Picathartes oreas constructed on a tree. Bull. Afr. Bird Club 7: 132.
- White, F. (1983) Vegetation of Africa a descriptive memoir to accompany the Unesco/AETFAT/UNSO vegetation map of Africa. Paris, France: UN Educational, Scientific and Cultural Organization.